Property Information:

- 2 Acres of Land (MOL)
- 291' Fronting NW 39th Expressway/US Route 66
- > 37,000+ Cars Per Day NW 39th Expressway
- Zoned C-3
- Utilities On-Site
- Existing Entry Drive with Thru Traffic to N. Tulsa Avenue
- > \$21.00 PSF; Delivered As-Is

Premium Commercial Pad Site

High Traffic Counts

Unobstructed Sight Lines

Excellent Demographics

Superior Access

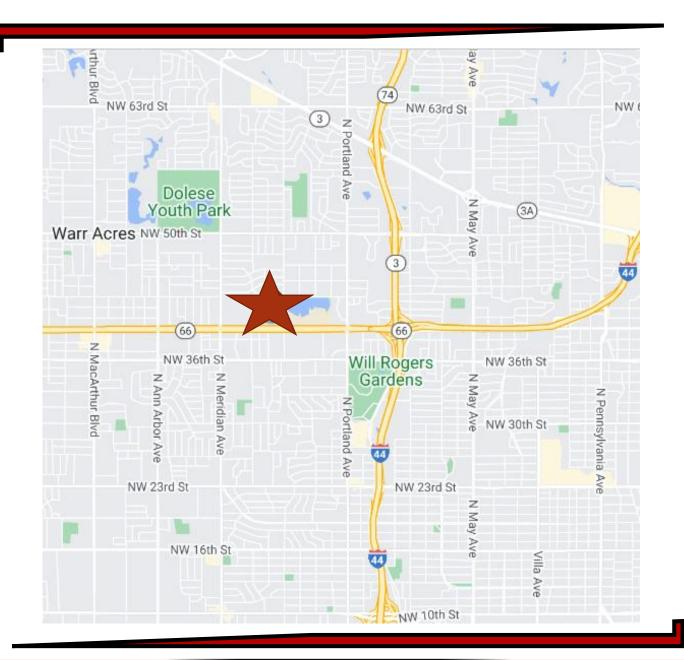
Primary Retail and Commercial Corridor



Randy **Vaillancourt**Managing Broker
405-210-6772 (mobile randy@avenuecre.com



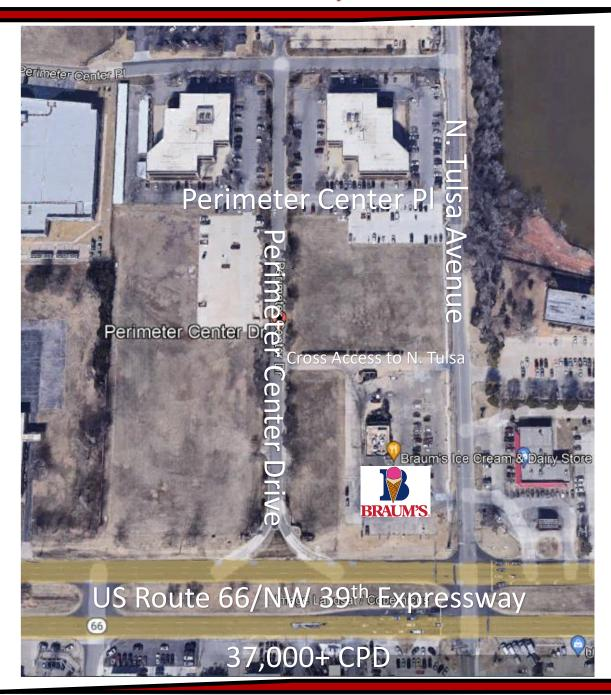
Fronting US Route 66/NW 39th Expressway One Block West of I-44



Randy **Vaillancourt**Managing Broker
405-210-6772 (mobile randy@avenuecre.com



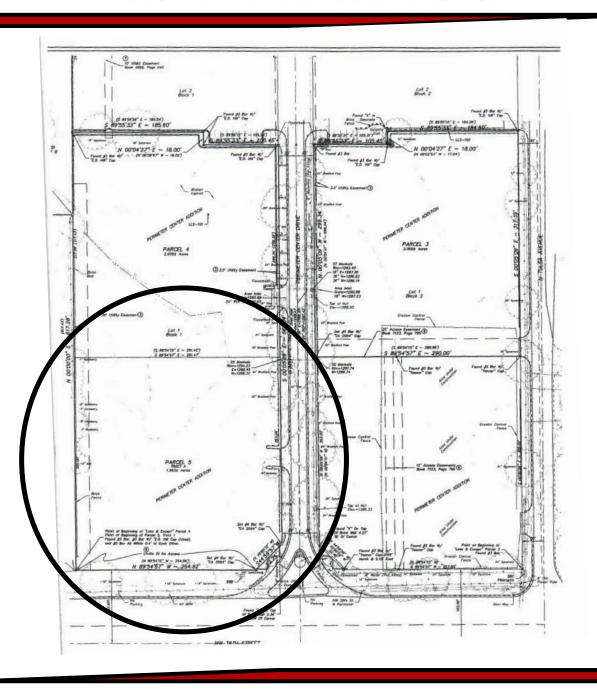
Cross Access with Adjacent Businesses



Randy **Vaillancourt**Managing Broker
405-210-6772 (mobile randy@avenuecre.com



Parcel Plan - 5 Tract A 1.993 Acres MOL



Randy **Vaillancourt**Managing Broker
405-210-6772 (mobile randy@avenuecre.com



Public Zoning Information

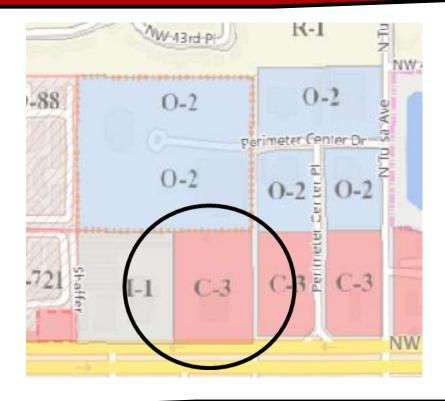
Zoned C-3

GISID: 281032

City of Oklahoma City

For more information:

Code of Ordinances | Oklahoma City, OK | Municode Library



Randy **Vaillancourt**Managing Broker
405-210-6772 (mobile randy@avenuecre.com



Demographic Information:

	1 Mile	3 Miles	
Population	11,700	109,302	
,	,	,	
Households	5,292	47,170	
Average Age	37	36	
Median HH Income	47,333	48,508	
Daytime Employees	4,725	60,310	

Traffic Information:

TRAFFIC COUNTS	Traffic	Count	Distance
Collection/Cross Streets	Volume	Year	(m)
NW 39th Expressway/Williams St	37,552	2022	0.13
NW 36th St/Amelia Ave W	14,089	2022	0.36
N Tulsa Avenue/NW 39th Exp	5,138	2022	0.19

Randy **Vaillancourt**Managing Broker
405-210-6772 (mobile randy@avenuecre.com

